

Developed by the Anderson Township Transportation Advisory Committee (TAC). Adopted by the Board of Township Trustees of Anderson Township, OH

Acknowledgments

Transportation Advisory Committee:

Viki Beck

Jeni Berreth

Kevin Comerford

Peg Fenner

Stephen Feagins

Jamie Grubert

Brian Gay

Joe Hice

Dave Habegger

Jay Lewis

Pinky Kocoshis

Karen Ringswald Egan

Ken Kushner

Paul Sheckles

Mike Niehaus

Karl Sieber

David Rose

Cynthia Sieber

Ken Vincent

Paul Sian

Trails Plan Update Subcommittee:

Brian Gay

Tim Kreimer

Karen Schwamberger

Mike Niehaus

Peg Fenner

Karen Ringswald Egan

Karl Sieber

Paul Sheckels

Vicki Beck

Matt Chaffin

Lindsey Griffis

Jim Willis

Township Staff:

Paul Drury, AICP Sarah Donovan, AICP Chris Cavallaro Stephen Springsteen Ashley Reynolds, Co-op Brendan Cloutier, Co-op

Township Trustees:

R. Dee Stone Lexi Lausten Joshua S. Gerth

Township Fiscal Officer:

Kenneth G. Dietz

Township Administrator:

Vicky Earhart

Assistant Township Administrator

for Operations:

Steve Sievers, AICP



Table of Contents

- 4 Introduction
- 7 Public Engagement
- 8 2023 Trails Plan Changes
- 9 Complete Streets
- 12 Sidewalks
- 14 Shoulders
- 15 Bicycle Improvements
- 16 Natural Trails
- 17 Corridor Studies
- 18 Crosswalk Marking Enhancements
- 19 Pedestrian Activated Crossing Systems
- 20 Crosswalks At Intersections
- 21 On Street Pavement Marking
- 23 Ohio River Trail
- 24 Implementation
- 33 Appendix A: Policy on Prioritization of Improvements
- 36 Appendix B: 2023 Anderson Trails Map
- 37 Appendix C: Sidewalk Ranking
- 38 Appendix D: Projects in Planning
- 39 Appendix E: Proposed Improvements to Sidewalks



Introduction

The 1993 Anderson Township Transportation Plan and the 1986 Sidewalk Plan identified the need for walkways, bike ways, and trails to facilitate non-vehicular movement and provide ready access to locations such as schools, post office, parks, retail centers, libraries, recreational facilities, health centers, and mass transportation.

As a legacy of the Anderson Township Bicentennial celebration, the Anderson Trails concept recognized the need and began the process to provide the links to connect desired destinations with areas which have existing walkways or are otherwise regarded as safe for pedestrians or bicyclists. Another goal of the Anderson Trails Program is improvement of the quality of life and community spirit by allowing leisurely movement between neighborhoods.

When this plan was first assembled by the volunteer Transportation Advisory Committee (TAC) in the spring of 1998, the intent was to identify and record specific possible sites from the general recommendations in the earlier Transportation Plan. Locations were inspected and data was gathered to determine the benefits that new walkways, bike ways, or trails would provide to the residents.





Developed on the basis of 1999 forecast of needs, the original plan was intended as a long range guide to help progressively improve walkway infrastructure by integration into annual planning and funding decisions and other opportunities prompted by related infrastructure improvements or land developments.

To provide a starting point for the comprehensive long range plan, the original document included an initial list of locations where linkage walkways could give high benefit to cost ratios. Such a list is included in this plan as well, for even as projects require professional services for design and costs estimates before funding of each, preliminary cost estimates provide a comparison of locations and for indication of magnitude of funding a long range plan.

The completion of more than 30 projects over almost 25 years has resulted in positive feedback from citizens. Township and Park District surveys and comments by individuals indicate strong demand for the opportunity to safely enjoy leisure or recreational walking or bicycling. The completed sections have improved commercial access to facilities and "liberated" people from confined neighborhoods. To date, over 25 miles of sidewalks and trails have been built since the levy was passed in 1998. In addition, the Township is currently engaged in sidewalk projects throughout the community.

Many residential subdivisions, long existing as well as newly developed, have sidewalks constructed by the developer. Also, zoning regulations are in place requiring sidewalks on commercial properties for new construction or redevelopment. For the best utilization of these sidewalks, links between them are necessary. Those which are most needed are along the older roads maintained by Hamilton County and which are key parts of the roadway network for the Township residents and businesses.

The entities responsible for road maintenance are shown on the map on the next page. To date, walkways along those important connections have been achieved only by Township initiated action and funding.

The Anderson Trails Plan Subcommittee of the Anderson Transportation Advisory Committee (TAC) has reviewed the 2018 Update to the Anderson Trails Plan document taking into account comments from the public as requested in the Anderson Insights newsletter, the Anderson Township Facebook page and from e-mail and phone calls. The Subcommittee also considered geographical balance in the development of the recommendations contained in the Anderson Trails Plan Priority Ranking Report as well as developing the plan with the concept of getting the "biggest bang for the buck", meaning the greatest number of residents gain access to specific destinations or other neighborhoods for the least cost. This plan forms the TAC's suggestions for trails improvements over the next 5 years, in an effort to continue the implementation.

Anderson Township Trails & Walkways Goals

- 1. Integration of walkways into ALL planning as the Township develops and evolves, consistent with the 1986 Sidewalk Plan
- 2. Development of a plan for on-going funding of this type of infrastructure improvements.
- 3. Creation of public recognition of the benefit and support of funding methods which may be developed.



Public Engagement

Anderson Township Trails and Walkways Plan Open House

This year's Anderson Trails Plan Update included a call for projects several times during 2022, including stories in several editions of Anderson Insights, the Township's newsletter, and through This led to both an in-person, and social media. All suggestions were reviewed and considered by staff and the Trails Subcommittee, comprised of volunteer members of the Township's Transportation and WeTHRIVE! Anderson committees. These groups generally met bimonthly beginning the Zoning Commission, and Township spring of 2022.

Once a draft plan was developed, it was posted on the website and a second round of community outreach occurred using these same methods. online, community open house on May 24, 2023 to review the draft projects. Input from this was used by staff and the Trails Subcommittee to update and finalize the plan for consideration by Hamilton County, The Township's Trustees. For adoption.

Transportation Advisory Committee 1999- 2023






2023 Trails Plan Changes

The Trails Plan Subcommittee reviewed the original Anderson Trails Plan update to evaluate potential changes or additions.

Big changes for this year's Update included an expansion of new topics. Namely, the focus was to look at safety improvements at crosswalk locations. Discussion and recommendations on the following pages relate to crosswalk striping, patterns, and possible signalization improvements. This also included the new topic area of on-street roadway striping to create pedestrian areas. These recommendations stem from school audit work undertaken by TAC in recent years, and striping changes from the Clough Pike Corridor Plan.

Another new area for this Update is the incorporation of non-motorized transportation recommendations from corridor studies on Beechmont Avenue and Clough Pike, as well as the Eastern Corridor. These projects are separated out as there may be additional Township TIF funds, or external monies, that may be able to advance implementation. TIF funds are monies collected from new development that must be used on capital improvments or purchases, like infrastructure, land purchases, and emergency vehicles.

A third focus for this year's Plan, coming back to more traditional trails projects, entails the ranking criteria. Rather than using the number of households within 4,000 ft, this has been changed to 1200 ft (about 1/4 mile), a more realistic walking distance to arrive at a potential segment.



Also, with regards to ranking, the formula is no longer applied to shoulder projects. Due to the complexity of such projects, and need to work with Hamilton County or the Ohio Department of Transportation, a decision was instead made to address such roadways and work with these agencies on a case-by-case basis. These projects were prioritized to help facilitate implementation.

Perhaps the largest change in this year's Update was the introduction of an Implementation Section. It was felt that a scheduled work plan or list would help to better facilitate the budgeting of financial and staff resources to guide implementation. This provides a realistic overview of what is actually possible to achieve, and also provides the community with a blueprint of projects through 2028, and the next Trails Update that is suggested by that time.

Complete Streets

In the 2009 Trails Plan Update there was discussion on the need for roadway improvements, such as shoulder widening, which would advance the concept of Complete Streets in Anderson Township (a complete street is a roadway that serves all transportation modes, including cars, bicycles, pedestrians, etc). At that time, comments were made regarding the importance of allocating funding and identifying projects for roadway widening, and subsequent to this the Board of Township Trustees identified annual funding for this type of improvement. The intent was that these funds would be used for widening in areas of the Township where the density of housing was not high enough to warrant sidewalks, or where walks would not be consistent with the character of the area.

The hope was that these funds could be used in repaving projects initiated by the Hamilton County Engineer or area utility providers, to add roadway width with their restoratrion efforts. The first use of these road widening funds for this purpose occurred in 2008 on Eight Mile Road, between Woodruff and Greenleaf, consistent with the Anderson Trails Plan.

In 2013, Anderson Township partnered with the Hamilton County Engineer's Office on the Salem Road Corridor Project to add approximately 1,000 feet of sidewalk, enhanced pedestrian crossing systems and repave and restripe the roadway to calm traffic and rationalize vehicular movements through the corridor.

Recent improvements, since the last Trails Plan, on Beechmont Avenue are certainly consistent with complete streets recommendations. In 2018, the Township introduced a "road diet", to begin implementation of its Downtown Anderson Plan. This reduced lane widths in the area between Wolfangel Road and Asbury Road, and the previously wide shoulder was utilized to introduce sidewalks and other pedestrian improvements.






Another example, stemming from the Township's 2018 Beechmont Plan, was to work with ODOT and their resurfacina of Beechmont planned for 2020. In advance of this, and consistent with the Plan, ODOT consulted with the Township on a possible new striping plan. The result of this was the introduction of bike lanes through much of the corridor. That project also upgraded handicapped ramps and introduced several sections of new sidewalks. This was the latest in years of Beechmont Corridor improvements, dating back to the early 1990's, that have made it safer for all modes of transportation.

This was all produced by a trail crossing study that was prepared by TAC and Township staff in 2007. The study identified possible improvements for many locations. This study was also the catalyst for a Safe Routes to School grant, to introduce improvements at school area crossings.

However, the study also discussed other strategies, such as traffic calming techniques mentioned earlier, which may help lower the speed of traffic in high pedestrian areas.

In the past, the Township worked with the Hamilton County Engineer's Office and Forest Hills School District to expand a school zone on Little Dry Run east of Wilson Elementary. The Township and County also installed a new school zone on Forest Road in front of Ayer Elementary and along Eight Mile Road north and south of Northport Drive.






Another aspect of complete streets entails bus transit and its relationship with Anderson Trails projects. TAC members continue a working relationship with METRO Staff to increase bus ridership in Anderson Township by helping METRO market their message to potential new bus passengers. The Township is helping METRO identify aspects of their service that may hinder ridership in the future.

There has been a longstanding pattern of the Township supporting bus infrastructure. This is highlighted by the construction of METRO's first suburban park and ride facility, Anderson Center Station, in 2005, which is currently being redeveloped into a new mixed use structured facility. Other METRO improvements have included, but not been limited to bus shelters and bus pull off areas and the Township has been fostering connection to these areas.

Hamilton County voters approved a 2020 tax to enhance infrastructure to support METRO, which included funding to local entities for related infrastructure improvements. The Township was fortunate to receive a grant in the inaugural 2021 cycle to construct forthcoming sidewalks on Elstun, and in 2022, for Beechmont Crosswalk improvements. This fund, and the potential expansion of METRO service with a crosstown route from Anderson Center Station to Kenwood, present opportunities to enhance infrastructure to such services.

The Township should continue its policy to help coordinate and encourage improvements with other government entities, non-profit, and private patrons/ partners.





Sidewalks

As outlined earlier, TAC met throughout 2022 and 2023 to revisit potential sidewalk segments and ratings that accompanied each segment. These ratings are based on the following criteria to arrive at a benefit factor (see Appendix A for more information):

- **Distance** Estimated distance in linear feet of the project or segment.
- Costs Anticipated costs of the project. These figures attempt to account for
 the terrain and other structure costs, but are only estimates. The Township may
 choose to enlist the services of an engineering firm to prepare estimates and
 compare with the figures in this report, all in an effort to obtain the most realistic
 anticipation of the projected costs.
- Approximate # of Homes Utilizing GIS Mapping, this figure attempts to identify
 the number of potential housing units that could utilize the trail. Also, this count
 attempts to identify apartments or condominiums as separate housing units.
- **Destinations** Indicates the weighted values of parks, schools, recreational facilities (such as the Five Mile or Ohio River Trail), shopping districts, public transportation facility, or other landmarks that will be served by the project.

The research from this Subcommittee also incorporated new segments that were not previously part of the Anderson Trails Plan, and the committee dropped some segments from the previous plan because of high cost to benefit factor, or plan duplication of other planned segments and not feasible for construction in the next 10 years.

As the subcommittee considered such streets for inclusion, various changes to the ranking formula were considered.

A change was made to reduce the calculation of households from a distance of 4,000' to 1,200'. Other modifications were studied, namely the introduction of criteria related to the speed limit, average speed, and traffic volume on roadways. These considerations or weights were suggested to help ensure that the Trails program does not focus only on Township streets where construction would generally be less expensive.

After working through various alternatives, a decision was made to not add these aspects to the formula. Rather, the subcommittee and staff felt that since the formula was not the only determinant of rankings and priorities, that the balance of projects on both Township and County roadways could be balanced in that manner (like geographic allocation has been for years).

It remains the intent that the Anderson Trails program does not seek to build sidewalks within neighborhoods. An assessment option exists for such situations, where nearby property owners finance such improvements. However, there is a recognition that some township roadways present key opportunities to link and complete the trails newtork.

Utilizing the data outlined in the priority ranking report, the Committee has outlined a suggested plan for sidewalks and other facilities beginning in 2023. This plan assumes that the regional trails and other previously funded projects will move forward in a manner that will not directly impact funding for the projects that appear in the following. The Trails Subcommittee recognized that in some parts of Anderson Township, constructing sidwalks would be cost prohibitive, based on our criteria of the number of houses to be served and the extreme building conditions the Township would face constructing these segments.

As in prior plans the Subcommittee hopes that alternatives to sidewalks will be built in these difficult areas of the Township. which in many cases have not been in close proximity to other Anderson Trails improvements. These projects include the use of shoulders or wider berms on some County right of ways and off road segments that may be built with public/ private joint projects.

Appendix B of this document includes a summary of the projects that are included for consideration for new trails.

Many great ideas were suggested by the public, but the analysis focused on those that would be realistic for construction in the next 5 years. Projects that had few households in the vicinity, were very costly, or that had environment/right of way limitations were removed from futher analysis. These are noted in Appendix D for it's important to factor these into longterm Township planning.

From the list of possible projects, the summary of trails projects for consideration in the next 5 years are noted in the Implementation section. It's important to note that for nearly all new trails projects external engineering consultant assistance is needed. As such it may take 2-3 years for a project to be built, and that is only after advances from this Plan into project development (which can take several years).

The key is to have numerous trails projects in the pipeline, as history has shown that for a variety of reasons, projects can slip or even be canceled or postponed. This will help to ensure the continued expansion of the trails network.



Shoulders

As mentioned earlier, this year's Plan Update builds off the structure of past Plans, but includes one major change to shoulder improvements. Rather than ranking these in the Plan using the benefit factor, as was done in the past, we have found that many external factors have slowed the general introduction of this treatment.

As such, it is believed the best time to improve such roadways is when they are slated for improvement or resurfacing. Further, as roadway pavement condition does not necessarily correlate with roadways with limited shoulder areas, the pavement condition often dictates the improvement schedule with Hamilton County or ODOT.

Hence, rather than ranking, the list of possible roadways is intended to be a touch point to consider when those agencies look for future improvements or roadway pavings. It's also a guide to the Township's possible initiation of such improvements.

Like sidewalks, shoulders are an area that may take a number of years to implement.



Shoulder Project Improvement Priority List:

High Priority:

- Newtown Road Turpin View to Newtown Village
- Newtown Road Clough Pike to Bartels Road
- Asbury Road Ayers to Coldstream Drive
- Ayers Road Five Mile to Asbury Road
- Little Dry Run Wycliffe Drive to Overlook Hills Drive
- Eight Mile Greenleaf to Hopper
- Hopper Road Asbury to Eight Mile

Moderate Priority

- Wolfangel Road Hampton Place to Clough
- Eversole Road Chestnut Ridge to Salem
- Birney Lane Watch Point to Five Mile
- Wayside Avenue Apple Hill to Salem

- Nordyke Koszo to Clermont County
- Hunley Road Clough to Royalgreen
- Lawyer Road Ravens Run to Newtown

Bicycle Improvements

Among the maps prepared with the original plan was an overall Anderson Township map with bicycle routes as well as walkways. The bicycle routes represented data from the 2009 Cincinnati Bike Route Guide produced by the Ohio Kentucky Indiana Regional Council of Governments rather than results of the study for this Anderson Trails Plan.

It is believed the walkways or sidewalks suggested in the original plan may be used by bicyclists, especially younger people. In certain locations, proposed walkways coincide with the bicycle routes of earlier regional bicycle plans. In some other locations where walkways have not been proposed due to a low benefit/ cost ratio, it is believed that widening a road berm to facilitate a bicycle route could be used by pedestrians in lieu of walkways.

As discussed above, in the original 1999 Trails Plan, as well as in subsequent updates, there was discussion about the need for bicycle improvements within the Township. Suggestions relating to this ranged from improved roadways, and better bike route signage, to dedicated bike lanes and multi-use trails.

The Five Mile Trail, the Ohio River Trail, and the Little Miami Trail provide accommodations for bicyclists and such users will also benefit from roadway expansions. However, TAC felt the need to identify some key areas in which bike route efforts need to be focused in the coming years. These roadways were selected to foster connections to the Anderson Trails system, and role with regards to providing linkages from Anderson Township to forthcoming regional trails along the Little Miami and Ohio Rivers.

The suggested improvements for the aforementioned roadways vary, and could include at a minimum installation of bike route signs and other infrastructure changes such as changing of storm drain inlets to be bicycle friendly or improved lane striping. Many of these recommendations are discussed in more detail in the OKI Regional Bicycle Plan, and the improvements for a given area could vary depending on the environment.



Roadways Identified for Expansions and Cycling Enhancements

- Round Bottom Road Village of Newtown to Clermont County
- Salem Road City of Cincinnati to Beechmont Avenue
- Beechmont Avenue Cincinnati Corporation Line (Birney Lane) to Clermont County Line
- Five Mile Road Nimitzview Drive to Kellogg Avenue (Ohio River Trail)

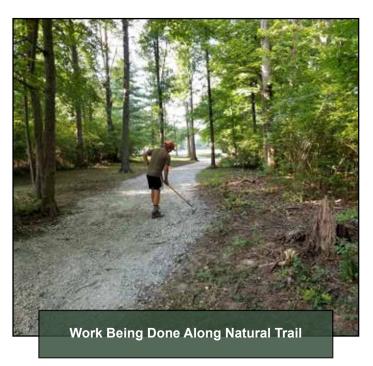
Natural Trails

Natural trails including unpaved areas, can provide important neighborhood connections to the Trails network of destinations and due to their surrounding natural environment, typical asphalt or concrete trails may not be keeping in context with the surroundings (or prohibited, in the case of Township Greenspace properties).

Thus, in these areas consideration should be given to the modest improvements of existing trails with mulch, or establishment of future connections that could range from improved mulch to some sort of natural paver or eco-friendly dust free surface to facilitate their usage.

Some natural connections that have been made already in the Township include connecting the Heritage Center Property at Eight Mile, Forest to Ayer Elementary School through Anderson Township Greenspace and Forest Hills Schools District property.

As with past Trails Plan Updates, the TAC reviewed a myriad of connections, including sidewalks and trails, roadway widening, and natural connections such as these. While these were not ranked according to a priority system, like sidewalks, this effort resulted in a list of possible connections:



Opportunities for Natural Trail Pedestrian Connections:

- <u>Rowanta Drive</u> Pedestrian connection from Rowanta Drive to Five Mile Shopping Center and office area through Anderson Township Open Space
- <u>Shangrila Drive</u> Pedestrian connection from Shangrila Drive to Nimitzview Drive through Anderson Township Greenspace Parcel
- <u>Forestlake Drive</u> Pedestrian connection from Forestlake Drive to Eight Mile Road near Stoney Bridge Drive along Hamilton County and Anderson Township open space and Anderson Greenspace
- <u>Little Miami Scenic Trail</u> Connection from the Little Miami Scenic Trail to Anderson Township Greenspace at old farm road entrance
- <u>Fox Brooke</u> Fox Brook Place to Wolfangel, linking Bruns Lane and neighborhoods off State Road through Clough United Methodist Church to forthcoming sidewalk and trail links along Wolfangel Road

Corridor Studies

The Anderson Trails Plan has historically been the guide for the Township's investment, planning-wise or financially, on non-motorized improvements. However, it's not been the only such driver of projects. Funding provided by the Township for other projects, as well as external sources, has resulted in pedestrian and bicycle enhancements.

Since the last Anderson Trails Plan
Update in 2018, additional planning
initiatives have added to the number
of recommendations for sidewalks and
bicycle improvements. This is highlighted
by the updated Beechmont Plan and
Eastern Corridor studies, as well as
Clough Pike Corridor Study. Through
discussions with the Transportation
Advisory Committee, staff felt if would
be helpful to separate these projects
from trails planning, yet also ensure
they are a component of the Plan,
future planning/enginnering efforts, and
ultimately implementation.

The following projects have been extruded from those Plans or studies and are identified below. They are also prioritized based on some of the following criteria:

- Completing missing gaps in pedestrian network, especially where other options (i.e. parking lots) do not exist
- The opportunity to coordinate with property redevelopment or companion public project
- Current use by pedestrians
- Relative cost/benefit of such a connection

Due to the complexity, or in some cases multi-jurisdictional nature of these suggestions, the following projects could likely entail working with other agencies/communities, and/or securing grant funds.

Map of Five Mile Trail Connection to Little Miami River Trail



Corridor Improvement Priority List:

High Priority:

- Beechmont Avenue Mt. Washington Border to Anderson Parks RecPlex
- Beechmont Avenue Voll to Tallberry
- Turpin Hills Drive to SR 32 Connection

Moderate Priority

- Beechmont Avenue Witt to Tri-Health building
- Beechmont Avenue APG to New England Club
- Beechmont Avenue Grammas Pizza to Speedway
- Clough Pike Gilchrest to Forestcrest Drive

- Beechmont Avenue Taco Bell to Remax
- Beechmont Avenue Eight Mile to Graeters

Crosswalk Marking Enhancements

Another outgrowth of the Township's prior Safe Routes to School and crosswalk planning work has been the enhancement of crosswalk markings, namely the use of piano or patterned crosswalks to help draw attention to these areas. This has included working with the Hamilton County Engineer's Office and Ohio Department of Transportation to standardize such markinas, since most higher volume crosswalks in the community fall under their jurisdiction.

The Hamilton County Engineer's Office has allowed the decorative treatment, such as a brick pattern, with streetscape projects or on a trial basis. These have not yet been introduced at an ODOT crossing.

ODOT has generally allowed piano striping at all locations, including allowing the Township to install such crosswalks at all signalized intersections along Beechmont over 15 years ago. ODOT has since replaced these marking with new piano markings.

Otherwise, Hamilton Couny typically allows piano striping at mid-block crosswalks, and where a stop sign or traffic signal exists, uses two parallel lines to identify the croswalk. The school walk audit, undertaken by TAC and Township staff in 2018 identified opportunities for such markings near schools.

Regardless, it was suggested that the Township work closely with the schools on a case-by-case basis to improve the visibility and appearance of these locations, which are heavily used by students. The intersections below are suggested and were ranked into high, medium, and low priority based upon the following considerations:



Crosswalk Enhancement Priority List:

High Priority:

- Sherwood Elementary Textured/Patterned at Robinway/Grantham
- Summit Elementary Textured/Patterned at Northport/Hilltree
- Summit Elementary Textured/Patterned at Hilltree/Bethany

Moderate Priority

- Maddux Elementary Textured/Patterned at High Meadows/Wetheridge
- Maddux Elementary Textured/Patterned at Alnetta/Rosetree
- Maddux Elemenatry Textured/Patterned at Rosetree/Maddux Drive

- Ayer Elementary Textured/Patterned at Eight Mile and Forest
- Summit Elementary Textured/Patterned at Eight Mile/Northport
- Wilson Elementary Textured/Patterned at Wolfangel/Little Dry Run
- Wilson Elementary Textured/Patterned at Little Dry Run/Wilson's East Drive

Pedestrian Activated Crossing Systems

As mentioned earlier, TAC's and staff's work associated with school walk audits identified other travel options that are incorporated into this Plan update for the first time. One such area which actually dates back over 15 years, is the improvement of existing crosswalk locations.

Anderson Township's 2007 Safe Routes to School Plan identified key crosswalk locations for improvement. This included both new and existing walks, with recommendations including enhanced striping, possible user activated signals, and other suggestions.

Over the years, many of these were enhanced, with a boost from the Township's 2008 award of the inaugural round of Safe Routes to School funding from the OKI Regional Council of Governments and Ohio Department of Transportation. The monies were used to introduce pedestrian activated flashing equipment to four crosswalks on county roadways in close proximity to elementary schools.

Similar equipment has since been introduced at four other locations in the community. New ODOT design standards for pedestrian crossing could present the opportunity for new locations.

Based on feedback received over the years from residents, and through the Anderson Trails Public input process, TAC and staff felt it timely to identify potential locations for such a treatment. A number of existing crosswalk locations share the following features that would make them good candidates for crossing systems.

- Current use by pedestrians
- Volume of traffic in crosswalk area
- Geometry of roadway in crossing location limits sight distance for motorists and/or pedestrians



Crossing Systems Priority List:

High Priority:

- Eight Mile Road @ Little Harbor Drive
- Little Dry Run Road @ Wilson Elementary School Bus Driveway
- Hunley Road @ Royalgreen Drive

Moderate Priority

Clough Pike @ Harcourt Drive

- Asbury Road @ Coldbrook Drive
- Four Mile Road @ Philips Drive
- Clough Pike @ Turpin Hills Drive

Crosswalks At Intersections

Another crosswalk component, new to this Plan update, stems from the Township's 2021 Clough Pike Corridor Study. That study, which was developed through 2020, solicited public input on a wide variety of improvements to the corridor, from vehicular, through public transit, pedestrians and bicycling.

One short term, high-priority, recommendation from this study was the introduction/adjustment/standardization of crosswalk markings and stop bars for crossings that paralleled Clough (i.e., at intersecting roadways). The recommendation was to ensure stop signs were "behind" the crossing area, and that stop bars were added, along with two parallel lines, to bring attention to pedestrians.

Some locations also did not have a striping treatment, particularly where Township streets intersected County roadways. In 2021, staff undertook an inventory of these locations and developed striping improvement recommendations for intersections along Clough Pike. These were modified in early 2022.

Several comments were raised through the Trails Plan update by the public, noticing these changes, were suggesting the standardization of these across the community. Township staff believed this was a short term, high safety, low-cost project that would make improvements across the community, and the TAC agreed.

Hence, the suggestion in this Plan Update is to begin an effort to update over 80 such locations across the community, which will appear in appendix F. It is suggested this effort begin with those areas in the southwest part of the community (south of Beechmont Avenue and west of Five Mile Road), due to the number of intersections, presence of sidewalks in the area, and dense development pattern. Once these areas are addressed, which account for more than half of the locations, the same treatment could be introduced to remaining areas of the community.




On Street Pavement Markings

In 2018, TAC, along with Township staff, undertook school walk audits around each of the six elemantary schools, along with Nagel Middle School. This process, along with a 2019 student transportation survey that was administered to Forest Hills School District on street pavement markings and parents of elementary school students, helped to identify transportation decisions/patterns, and barriers, for students walking or bicycling to school.

The audit prepared by staff and the TAC was incorporated into the trails plan in a variety of ways, including possible new sidewalk segments. A key focus, however, was the ability to make short term improvements to existing infrastructure.

Namely, there were sections of roadways where possible striping could be added to provide better awareness for non-motorized uses, as well as possible crosswalk striping enhancements. Ultimately, both crosswalks enhancement plans become new areas of focus in this Anderson Trails Plan.

Resulting from this work, a number of areas where on street pavement markings, in lieu of or in advance of future sidewalks, are suggested. The introduction of such striping on Woodcroft Road in 2020 provided a local example of such a roadway striping pattern, that could be introduced in other areas.



After soliciting community input on possible widespread pedestrian improvements, additional areas not necessarily near schools are identified for possible treatment. The conditions for such locations include areas where the following situation may exist:

- Gaps between existing walks or infrastructure
- Right of way or limitations to acquire easments to build sidewalks
- Wider roadways with limited use of on-street parking where pavement areas could be easily converted to such a use
- Roadways with ample line of sight for pedestrians and motorists and limited grade changes
- Current use by pedestrians and lower travel speeds where such uses can co-exist
- Identification in past studies, such as the School Walk Audits

After identifying potential streets for pavement markings, staff and the Committee then grouped the locations below into high and moderate priorities. This was done in order of ease of application and ability for the following roadways where improvements can facilitate the non-motorized travel experience.





Street Pavement Markings Priority List:

High Priority:

• Forestlake - Lancelot to Clough Pike


Moderate Priority

- High Meadows Drive Birney Lane to Existing Sidewalks
- Stonington Drive Connect Existing Sidewalks
- Pamela Drive Existing Sidewalk to Forest Road

Ohio River Trail

Anderson Township is involved in regional trail or walkway projects, and has received grant funding for the study and/or construction of these facilities. Thus, due to the presence of a funding mechanism other than the Anderson Township Road Levy or TIF funds, or the fact that they are currently being studied independent of this plan, they have been excluded from this plan.

The Ohio River Trail is one such project. It is a 14+/- mile multimodal trail linking the City of Cincinnati from Lunken Airport through Anderson Township and terminating in the Village of New Richmond. With the initial guidance of the Ohio Kentucky Indiana Regional Council of Governments (OKI), and participation of each jurisdiction along the corridor, a yearlong study of this route concluded in 2000. This study identified the costs of various routes and identified a preferred alignment.






While additional detail study of this corridor is progressing, each jurisdiction, including Anderson Township, is now moving forward with its own implementation strategy. Similarly, other jursidictions are also studying and moving forward with segments within their community, but each working closely with the others as part of the Ohio River Trail Planning committee. The first phase of the Ohio River Trail is a 1.4 mile segment in Anderson Township between Sutton and Five Mile Road, with the alignment on the north side paralleling Kellogg Avenue. It was built in 2010 and 2011.

Anderson Township received a grant to complete preliminary engineering to determine opportunities and obstacles to implement the Ohio River Trail from Five Mile road to the Clermont County border. Currently, the Township is building on that work by collaborationg with the Ohio Department of Transportation and Duke Energy to look at options east of Five Mile Road. The Township is also working with other government entities to coordinate efforts to complete this important regional trail system to the east and west.

Implementation

The Anderson Trails program is a glowing example of how citizen input and community desires have been incorporated into the planning process, and ultimately have translated into the implementation of community improvements. The initial Anderson Trails Plan in 1999 was recognized by the Ohio Planning Association, a chapter of the American Planning Association, with it's community planning award. In the years following, the Plan or updates, have been lauded by other county and regional organizations.

As TAC was preparing the current Trails Plan update, and with the continued expansion of this guide into new areas (crosswalks, roadway striping, etc.), it was clear that there are a variety of projects that would enhance this network. In an effort to balance these, staff felt it would be beneficial to translate these projects into an annual work plan. This plan will help foster budgeting and implementation for these projects.





The following pages provide such a guide for recommendations to move from the Plan into project development. Thus the implementation diagram below seeks to illustrate this process.

The first step for a sidewalk, trail or similar project, where the services of an engineering consultant are required, would entail preengineering to determine feasibility or other challenges (environmental, right of way, cost, etc.). If a project makes it through that step and is deemed feasible, it would transition into engineering, and then ultimately into construction. Typically, this would be a 2-3 year process, or more.

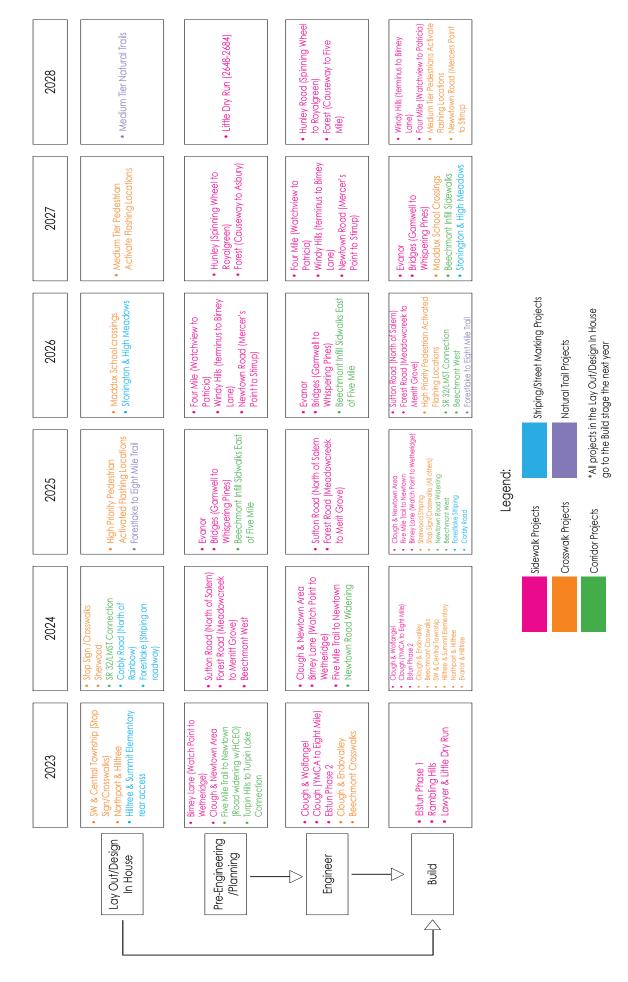
The Plan has been updated four times, each adding more detail and guidance to staff and the Board of Township Trustees to make key decisions related to the Township's non-motorized network. This has materialized to nearly 23 miles of new sidewalks and trails, and countless crosswalk or other safety improvements, with numerous projects in the planning and implementation stage.

Other projects, such as roadway striping, crosswalk improvements, etc. may be designed in house, by staff. Those are then able to move more quickly into implementation, more often due to the reduced complexity, need for engineering services, and general lower cost.

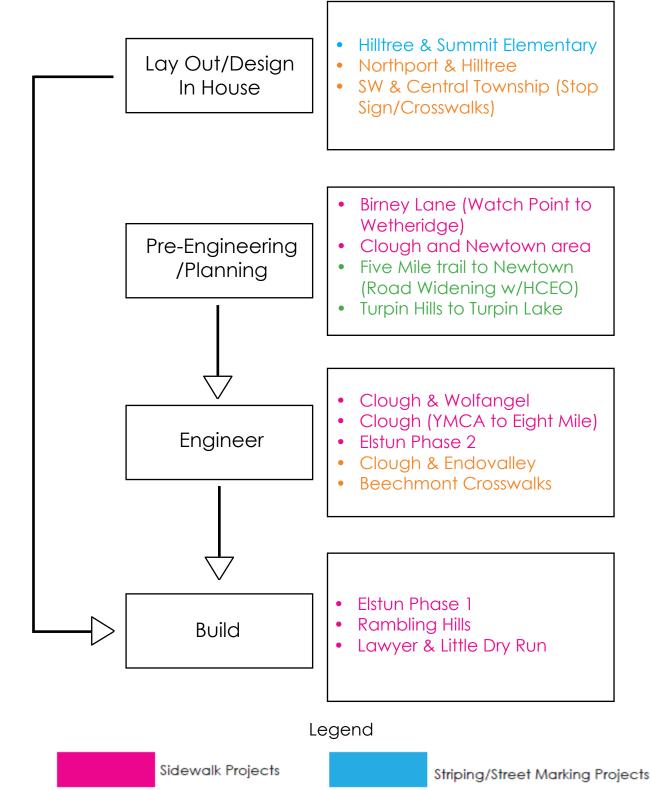
Staff hopes this guide helps to set a projection of the annual work plan for the coming years. Since this is a new part of the Trails Plan, it will likely have to adjust as necessary and as situations change. Nonetheless, this provides a more realistic projection of what may be implemented in the next five years. It also is depending on the availability of staff, and considerable Township TIF funding (beyond the initial Road & Bridge levy funds that were allocated to the Anderson Trails Plan). That is an annual decision by the Board of Trustees, in setting the preliminary, and ultimately adopting the permanent, Township budget.



Project Implementation 2023-2028



2023



Crosswalk Projects

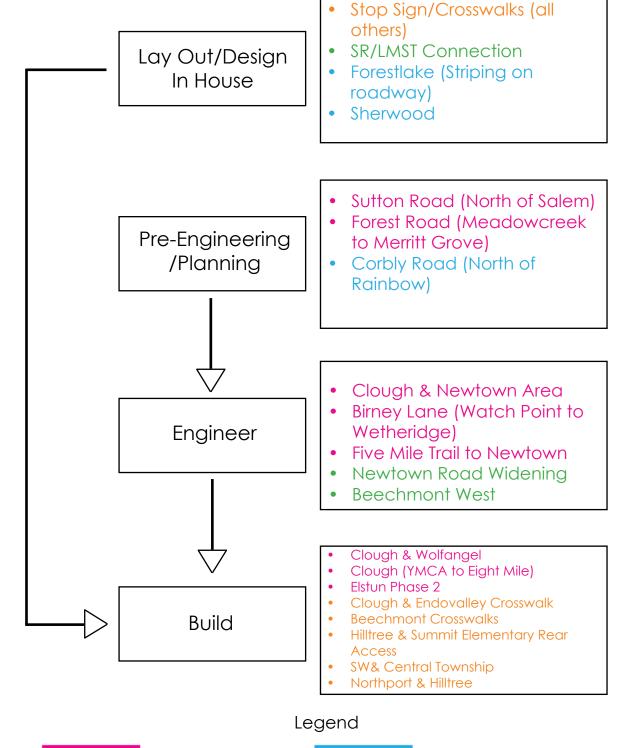
Corridor Projects

go to the Build stage the next year

Natural Trail Projects

*All projects in the Lay Out/Design In House

2024



Sidewalk Projects

Crosswalk Projects

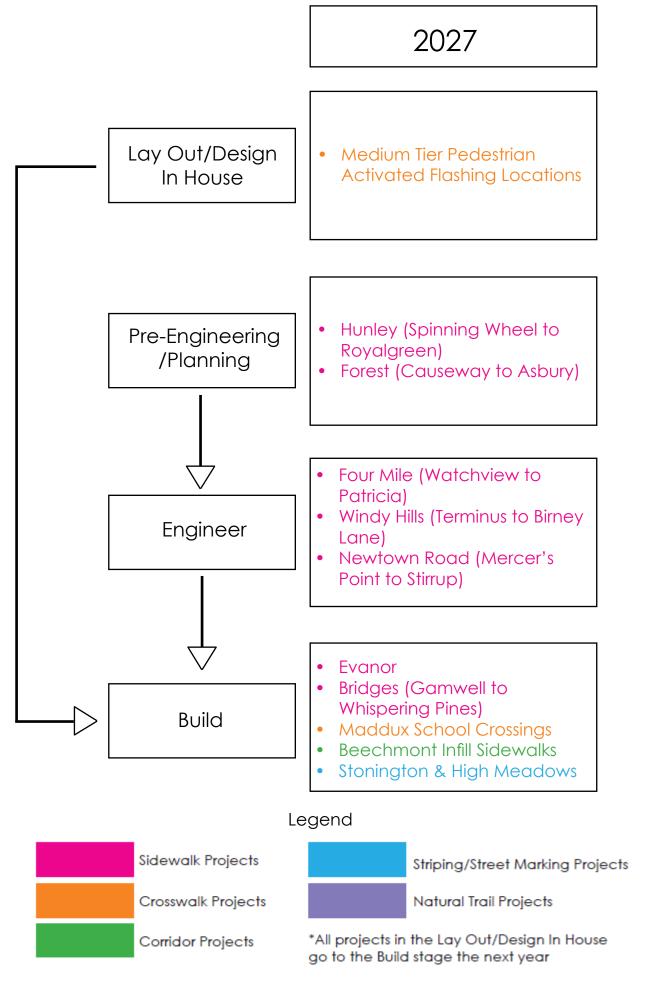
Corridor Projects

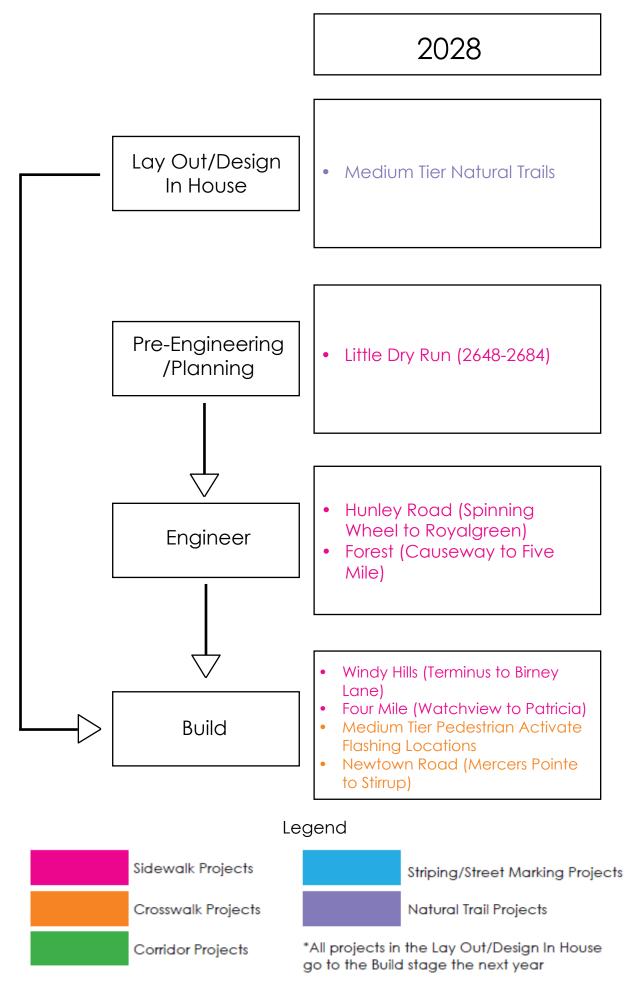
Striping/Street Marking Projects Natural Trail Projects

*All projects in the Lay Out/Design In House go to the Build stage the next year

2025 High Priority Pedestrian Lay Out/Design **Activated Flashing Locations** In House Forestlake to Eight Mile Trail Evanor Bridges (Gamwell to Pre-Engineering Whispering Pines) /Planning Beechmont Infill Sidewalks East of Five Mile Sutton Road (North of Salem) Engineer Forest Road (Meadowcreek to Merritt Grove) Clough & Newtown Area Birney Lane (Watch Point to Wetheridge) Five Mile to Newtown Sherwood Striping Stop signs/Crosswalks (all others) Build Newtown Road Widening **Beechmont West** Forestlake Striping Corbly Road Legend Sidewalk Projects Striping/Street Marking Projects Crosswalk Projects Natural Trail Projects Corridor Projects *All projects in the Lay Out/Design In House go to the Build stage the next year

2026 Lay Out/Design Maddux School Crossings Stonington & High Meadows In House Four Mile (Watchview to Patricia) Pre-Engineering • Windy Hills (Terminus to Birney /Planning Lane) Newtown Road (Mercer's Point to Stirrup) Evanor Bridges (Gamwell to Engineer Whispering Pines) Beechmont Infill Sidewalks East of Five Mile Sutton Road (North of Salem) Forest Road (Meadowcreek to Merritt Grove) High Priority Pedestrian Activated Build Flashing Locations SR 32/LMST Connection Forest Lake to Eight Mile Trail Legend Sidewalk Projects Striping/Street Marking Projects Crosswalk Projects Natural Trail Projects Corridor Projects *All projects in the Lay Out/Design In House go to the Build stage the next year





Appendix A

Policy on Prioritization of Trails Plan, Alternatives and Additions to the Anderson Trails and Walkway Plan

The Anderson Trails and Walkway Plan dated June 15, 1999, was adopted by the Board of Township Trustees on July 15, 1999. the plan identifies and describes locations for potential authorization of engineering and construction, but does not establish a hierarchy of importance or a sequence for implementation.

To assist in establishing priorities, the Transportation Advisory Committee presents a method including calculated Ratings, Rankings, and a common sense approach to other considerations, as outlined below. This method was periodically updated in subsequent plans.

Step 1: Rating of Each Project (By Location, Segment, or Option)

A numerical rating is calculated by using a formula based on the concept of the greatest benefit for the most residents compared to the required expenditure. It utilized physical data and weighted values reflecting the character and volume of anticpated usage.

Benefit Rating = (Number of housing units impacted multiplied by the sum of the weighted values assigned to destinations) divided by (costs in thousand of dollars)

The number of housing units is those within 1200 feet linear feet of accessible destinations

Weighted values assigned to certain/specific destinations that are made accessible:

The numerical calculation results in a Benefit Factor number (see table below) which will be used in the ranking process (see Step 2)

Costs are the estimates of engineering and construction for a given segment. See Example 1 on Page 35 for application of the formula and data.

Weighted V	Weighted Values attached to Destinations		
Beechmont Corridor	4	Other Recreational (swim club, Health Plex,	2
Schools/Recreation	3	YMCA, ect.)	Z
Parks	3	Connect to Existing Sidewalk	2
Five Mile Trail, Asbury, Eight Mile, Salem	3	Business Center	2
Library	2	Bus Stops	1
Ohio River Trail	2	Coordinating/Public Project	1

Step 2: Ranking and Priority of Projects

Rankings of High, Intermediate, or Low would be assigned to projects by grouping based upon the Benefit Factor number developed in Step 1; the High group would include those with the greatest numerical values.

Priority is given to those in the High group with allowance for the discretionary application of other factors including but not limited to:

- 1. Additional connections by ond the 1200 linear feet;
- Coordination with other infrastructure improvements;
- 3. Cost Sharing from entities outside of the Township financial operation;
- 4. Improvement of a significant safety problem

Rankings (and Rankings if there are significant changes affecting the location) shall be reviewed annually by the Transportation Advisory Committee as it makes recommendations on projects at the time of budget review and preparation, customarily occurring in early Fall.

Additions to the Plan

Future additions to the adopted plan that may be initiated by the Transportation Advisory Committee, Township Administration, or requested by other individuals or groups shall be evaluated in a manner similar to those in the original adopted plan. The Transportation Advisory Committee will develop the Rating and recommendation for Ranking, but any decision to amend the plan or implement a specific project will be made by the Board of Township Trustees.

Cost Shared Between Township and Other Individuals or Groups

For additional trails requested by individuals or groups on the basis of their sharing the project cost with the Township, certain limitations will apply. The Township Trustees will evaluate each of these proposals on a case-by-case basis, to determine the Township's share

Following are two examples of how the rating system was appplied to specific sections of the approved Anderson Trails Plan. Dollar estimates used are also from the approved plan, but are not necessarily firm estimates.

Example 1 Heritage Center, Ayer School, Veterans' Park Area

- # of households within 1,200 linear feet 564
- Construction Cost Estimate (in thousands) \$103,000
- Weighted Value of Destinations 7

 $(564 \times 7) \div $103 = 38.33$ Benefit Factor

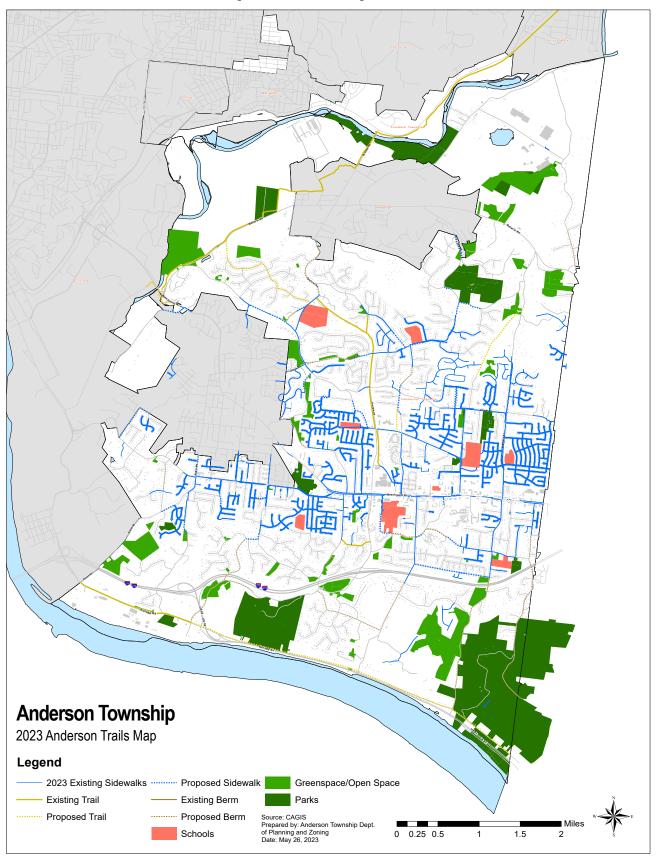
Example 2 Little Dry Run (Wilson School Area)

- # of households within 1,200 linear feet 506
- Construction Cost Estimate (in thousands) \$215,500
- Weighted Valiue of Destinations 2

 $(506 \times 2) \div \$215.50 = 4.69$ Benefit Factor

Appendix B.

2023 Anderson Township Trails Map



Appendix C.

Sidewalk Rankings

9,	Now Agency Industriolas		Dollar Cost Der	Dollar Cost Ber Cost Estimate (in	Cost Estimate (in Value of	Benefit
au.	Within 1320'	Linear Feet	Linear Feet	Thousands)	Destinations	Factor
	462	100	\$ 140.00	\$ 14.00	7	231.00
	vp 466	463	\$ 100.00	\$ 46.30	8	80.52
	yp 318	089	\$ 140.00	\$ 88.20	12	43.27
bridges road - gamweil to whispering rines	vp 268	425	\$ 180.00	\$ 76.50	12	42.04
Birney Lane - Wetheridge to Hitchingpost	234	171	\$ 260.00	\$ 44.46	5	26.32
Holz Ave - Glengariff to Autumn Leaf	vp 431	088	\$ 100.00	\$ 83.00	5	25.96
Forest Road - Causeway to Asbury Road HCEO	307	540	\$ 260.00	\$ 140.40	11	24.05
Sutton - Eversole to Patricia HCEO	287	943	\$ 140.00	\$ 132.02	6	19.57
Hunley - Spinningwheel to Five Mile Trail	432	1,294	\$ 220.00	\$ 284.68	11	16.69
Forest Road - Merrit Grove to Meadowland HCEO	302	996	\$ 220.00	\$ 212.52	11	15.79
Sutton Road - Salem to Cincinnati Boundary	264	1,052	\$ 140.00	\$ 147.28	8	14.34
State Rd - El Coyote to Bridges	471	2,210	\$ 180.00	\$ 397.80	11	13.02
Little Dry Run - 2648 to 2684 HCEO	213	009	\$ 220.00	\$ 110.00	5	89.6
Newtown Rd - Village of Newtown to Moundview Park/Linder Lane	285	1,300	\$ 220.00	\$ 286.00	6	8.97
Newtown Road & Laywer Road - Perthwood to Turpin View	318	1,850	\$ 220.00	\$ 407.00	11	8.59
Woodruff	751	4,900	\$ 220.00	\$ 1,078.00	10	6.97
Wayside Ave - Applehill to Salem	209	1,078	\$ 180.00	\$ 194.04	5	5.39
Berkshire Rd - Maddux to Clough	317	1,450	\$ 180.00	\$ 261.00	4	4.86
Bridle Road - Whitehouse to Johnson Hills Park	134	628	\$ 220.00	\$ 193.38	9	4.16
Four Mile Road - Watchview to Patricia	70	988	\$ 220.00	\$ 194.92	11	3.95
Little Dry Run and Bridle Road - Woodstone to Johnson Hills	190	1,595	\$ 260.00	\$ 414.70	8	3.67
Newtown Road - Stirrup Lane to Clough Pike	190	2,022	\$ 260.00	\$ 525.72	10	3.61
Birney Road - Watch Point to Wetheridge	62	1,236	\$ 180.00	\$ 222.48	5	1.39

Sidewalk Projects in Planning and Construction

Project Under Design	Lawyer Road & Little Dry Run - Wolfangel Road to Concordgreen Drive
Project Under Design	Clough Pike - YMCA to Eight Mile Road
Project Under Design	Rambling Hills Drive - Beechmont Avenue to Topaz Drive
Project Under Design	Elstun Road - LMST to Beechmont Avenue
Project Under Design	Markley Road - Anderson Valley Drive to English Garden Drive
Project Under Design	Wolfangel - Towerview to Delas Cove and or Clough Chase
Clough Corridor Study	Clough Pike - Newtown Road to Copperleaf

Not Feasible For Construction in the Next Five Years

Project Deemed Not Currently Feasible	Witt Road - Beechmont Avenue to Forest Road
Project Deemed Not Currently Feasible	Forest Road - Villages of Coldstream Apartments to Causeway Lane
Project Deemed Not Currently Feasible	Forest Road - Asbury Road to Anderson High School
Project Deemed Not Currently Feasible	Clough Pike - Foxhollow Drive to Bruns Lane
Project Deemed Not Currently Feasible	Clough Pike - Bruns Lane to Wolfangel
Project Deemed Not Currently Feasible	Clough Pike - Clough Chase Drive to Five Mile Road
Project Deemed Not Currently Feasible	Birney - Wetheridge Drive to High Meadows Drive
Project Deemed Not Currently Feasible	Hunley Road - Royalgreen Drive to Clough Pike
Project Deemed Not Currently Feasible	Markley Road - Foxview Drive to Woodcroft Drive
Project Deemed Not Currently Feasible	Wolfangel Road - Delas Cove to Hampton Place Drive
Project Deemed Not Currently Feasible	Eight Mile Road & Hopper Road - Greenleaf to Anderson Swim Club

Appendix E.

Proposed Improvements to Sidewalks and Crosswalks

2018 Priority (or proposal source)	Segment - In no particular order (Other than the first 8 projects from 2018)	PRELIMINARY Priority	ROW Agency	Number of Households Within 1320'	Estimated Linear Feet
ON STREET PEDESTRIAN LANES - Estimated Cost of \$10/Linear	nated Cost of \$10/Linear Feet of Striping				
School Walk Audit	High Meadows Drive - Birney Ln to Existing Sidewalk	Medium	Anderson Twp	929	1,757
School Walk Audit	Pamela Drive - Existing sidewalk to Forest Road	Low	Anderson Twp	550	2,711
School Walk Audit	Stonington Drive - Connect existing sidewalks	Medium	Anderson Twp	592	1,600
Resident Request	Forestlake - striping on hydrantside	High	Anderson Twp	422	1,232
CORRIDOR PLAN PROJECTS - Projects Vary in Cost, Some Plans	Vary in Cost, Some Plans Have Estimates				
Beechmont Corridor Plan	Beechmont Ave - Mt Washington Border to RecPlex (south)	High	TOGO	145	1,485
Beechmont Corridor Plan	Beechmont Ave - Voll to Tallberry (north)	High	TOGO	309	625
Beechmont Corridor Plan	Beechmont Ave - Witt to Tri-Health building (south)	Medium	ODOT	278	300
Beechmont Corridor Plan	Beechmont Ave - APG to New England Club (North)	Medium	TOGO	214	400
Beechmont Corridor Plan	Beechmont Ave - Taco Bell to Remax (South)	Low	ODOT	223	1,000
Beechmont Corridor Plan	Beechmont Ave - Grammas Pizza to Speedway (north)	Medium	ODOT	208	240
Beechmont Corridor Plan	Beechmont Ave - Eight Mile to Graeters	Low	TOGO	255	910
Clough Corridor Study	Clough Pike - Gilchrest to Forestcrest Way Drive (north)	Medium	HCEO	454	755
Eastern Corridor Plan	Turpin Hills to SR 32	High	HCEO	363	4,198
CROSSWALK UPGRADES - Potential Pedestrian Activated Warni	edestrian Activated Warning Lights - Estimated Cost of \$8,000/Location (2 Signs)				
Staff 2022	Eight Mile Road - Little Harbor Drive	High	Anderson Twp	232	
Staff 2022	Clough Pike - Harcourt Drive	Medium	Anderson Twp	245	
Staff 2022	Asbury Road - Coldbrook Drive	Low	Anderson Twp	235	
Staff 2022	Four Mile Road - Phillips Drive	Low	Anderson Twp	360	
Staff 2022	Clough Pike - Turpin Hills Drive	Low	Anderson Twp	169	
Staff 2022	Little Dry Run Road - Wilson Elementary School Bus Driveway	High	Anderson Twp	204	
Staff 2022	Hunley Road - Royalgreen Drive	High	Anderson Twp	282	
CROSSWALK UPGRADES - New Patterns - Extimated Cost of \$6	ns - Estimated Cost of \$6 000/Crossing (Duratherm/Thermoplastic)				
School Walk Audit		Low	HCEO	247	
School Walk Audit	Maddux Elementary Textured/Patterned at High Meadows/Weatheridge	Medium	Anderson Twp	379	
School Walk Audit	Maddux Elementary Textured/Patterned at Alnetta/Rosetree	Medium	Anderson Twp	370	
School Walk Audit	Maddux Elementary Textured/Patterned at Rosetree/Maddux Drive	Medium	Anderson Twp	348	
School Walk Audit	Sherwood Elementary Textured/Patterned at Robinway/Grantham	High	Anderson Twp	449	
School Walk Audit	Summit Elementary Textured/Patterned at Eight Mile/Northport	Low	HCEO	421	
School Walk Audit	Summit Elementary Textured/Patterned at Northport/Hilltree	High	Anderson Twp	444	
School Walk Audit	Summit Elementary Textured/Patterned at Hilltree/Bethany	High	Anderson Twp	467	
School Walk Audit	Wilson Elementary Textured/Patterned at Wolfangel/Little Dry Run	Low	HCEO	238	
School Walk Andit	Wilson Elementary Textured/Patterned at Little Dry Run/Wilson's East Drive Entrance	Low	HCEO	202	_

Appendix F.

Full list of New Crosswalks at Existing Unmarked Crossings

	GRADES - New Crosswalks at Existing Unmarked Crossings - Estimate		202
Staff 2022 Staff 2022	Salem Rd - Hawkstone Dr Sutton Rd - Ramundo Ct	HCEO HCEO	263 351
Staff 2022	Sutton Rd - Thole Rd	HCEO HCEO	336
Staff 2022	Salem Rd - Holz Ave	HCEO HCEO	435
Staff 2022	Salem Rd - Bruce Ave	HCEO	500
Staff 2022	Salem Rd - Beacon Rd	HCEO	524
Staff 2022	Beacon Rd - Beechwood Terrace	HCEO	593
Staff 2022	Salem Rd - Bondick Dr	HCEO	558
Staff 2022	Salem Rd - Schirmer Ave	HCEO	585
Staff 2022	Salem Rd - Mayoliffe PI	HCEO	578
Staff 2022	Salem Rd - Brooke Ave (north/south sides)	HCEO	590
Staff 2022	Salem Rd - Coolidge Ave	HCEO	578
Staff 2022	Birney Ln - Wetheridge Dr	HCEO	208
Staff 2022	Birney Ln - Windyhills Rd	HCEO	467
Staff 2022	Birney Ln - Grant Ave	HCEO	581
Staff 2022	Birney Ln - Foster Ave	HCEO	563
Staff 2022	Birney Ln - Nitram Ct	HCEO	538
Staff 2022	Birney Ln - Sherman Ave	HCEO	520
Staff 2022	Salem Rd - Wilshire Ave	HCEO	476
Staff 2022	Salem Rd - Ayershire Ave	HCEO HCEO	421
Staff 2022	Salem Rd - Alnetta Dr	HCEO HCEO	356
Staff 2022	Salem Rd - Joetta Dr	HCEO	346
Staff 2022	Salem Rd - Rosetree Ln (walking path connecting to Salem)	HCEO	377
Staff 2022	Ayerdayl Ln - Asbury Rd	HCEO	239
Staff 2022	Asbury Rd - Asbury Hills Dr	HCEO	270
taff 2022	Asbury Rd - Foxtrail Ln	HCEO	224
taff 2022	Beechmont Ave - Nordica Ln	ODOT	351
taff 2022	Nagel Rd - Pineterrace Dr	HCEO	196
taff 2022	Nagel Rd - Stonegate Dr	HCEO	192
taff 2022	Nagel Rd - Sacredheart Ln	HCEO	199
taff 2022	Eight Mile Rd - Winstone Ct	HCEO	319
taff 2022	Eight Mile Rd - Shenstone Dr	HCEO	351
taff 2022	Forest Rd - Pinewell Dr	HCEO	307
taff 2022	Forest Rd - Merrit Grove Ln	HCEO	322
Staff 2022	Eight Mile Rd - Brownsboro PI	HCEO	232
taff 2022	Nordyke Rd - Sunmont Dr	HCEO	199
taff 2022	Nordyke Rd - Prilla Ln	HCEO	219
taff 2022	Paddison Rd - Robinway Dr	HCEO	266
taff 2022	Paddison Rd - Oldbridge Rd	HCEO	360
taff 2022	Paddison Rd - Paddison Trails Dr	HCEO	375
taff 2022	Paddison Rd - Bluecrest Dr	HCEO	390
taff 2022	Clough Rd - Corbly Rd	HCEO	221
Staff 2022	State Rd - Wittmeyer Dr	HCEO	225
Staff 2022	Newtown Rd - Turpin View Dr	HCEO	165
Staff 2022	Lawyer Rd - Concordgreen Dr	HCEO	238
taff 2022	Hunley Rd - Turnberry Dr	HCEO	288
taff 2022	Hunley Rd - Titian Dr	HCEO	264
taff 2022	Little Dry Run - Wilson Elementary West Entrance	HCEO	239
taff 2022	Little Dry Run - Wilson Elementary East Entrance	HCEO	212
taff 2022	Little Dry Run - Monchateau Dr	HCEO	210
taff 2022	Little Dry Run - Oldforge Ln	HCEO	216
taff 2022	Little Dry Run - Kimbee Dr	HCEO	225
Staff 2022	Little Dry Run - Blairhouse Dr	HCEO	196
taff 2022	Little Dry Run - Woodstone Dr	HCEO	135
taff 2022	Eight Mile - Pine Run Dr	HCEO	169
taff 2022	Eight Mile - Little Harbor Dr	HCEO	238
taff 2022	Eight Mile - Heather Hill Blvd	HCEO	275
taff 2022	Eight Mile - Kilkenny Dr	HCEO	302
taff 2022	Eight Mile - Holdiay Hills Dr	HCEO	249
taff 2022	Eight Mile - Summitridge Dr	HCEO	342
taff 2022	Nagel Rd - Blackthorn Dr	HCEO	261
taff 2022	State Rd - Stonehouse Ln	HCEO	273
taff 2022	State Rd - Woodpine Ln	HCEO	396
Staff 2022	Clough Rd - Tall Pines Ln	HCEO	229
Staff 2022	Clough Rd - Muskegon Dr	HCEO	194